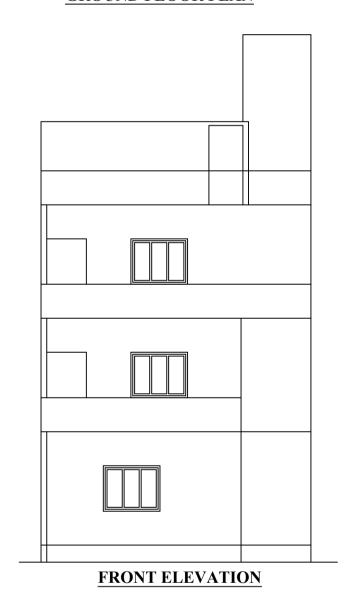
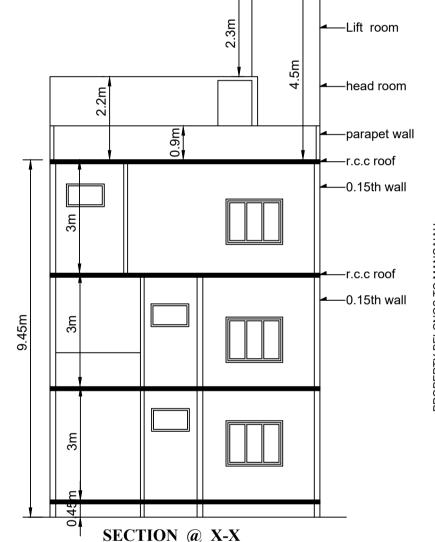
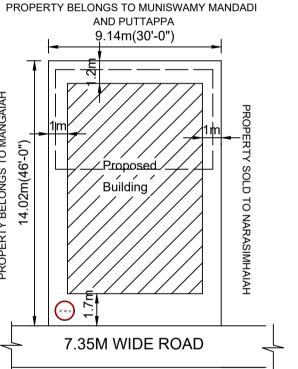


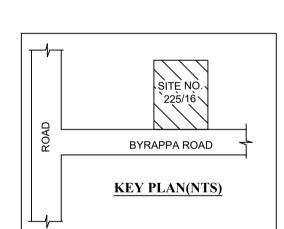
GROUND FLOOR PLAN







SITE PLAN(Scale 1:200)



Block USE/SUBUSE Details

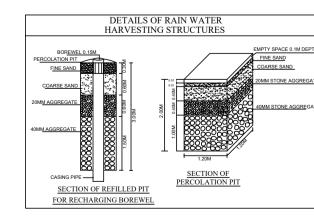
| | Category |
|----------------------------------------------------------------|----------|
| A (RESIDENTIAL) Residential Residential Bldg upto 11.5 mt. Ht. | R |

Required Parking(Table 7a)

| Block | Туре | SubUse | Area | Ur | nits | | Car | |
|--------------------|-------------|-------------|----------|-------|-------|------------|-------|-------|
| Name | i ype | Subose | (Sq.mt.) | Reqd. | Prop. | Reqd./Unit | Reqd. | Prop. |
| A (RESIDENTIAL) | Residential | Residential | 50 - 225 | 1 | - | 1 | 1 | 2 |
| | Total : | | - | - | - | - | 1 | 2 |

Parking Check (Table 7b)

| Vahiala Tuna | R | Reqd. | Achieved | | |
|---------------|-----|---------------|----------|---------------|--|
| Vehicle Type | No. | Area (Sq.mt.) | No. | Area (Sq.mt.) | |
| Car | 1 | 13.75 | 2 | 27.50 | |
| Total Car | 1 | 13.75 | 2 | 27.50 | |
| Other Parking | - | - | - | 8.54 | |
| Total | | 13.75 | | 36.04 | |



Block: A (RESIDENTIAL)

FAR &Tenement Details

Block

(RESIDENTIAL)

No. of Same

Up Area

255.50

255.50

14.82

14.82

| Floor Name | Total Built Up Area (Sq.mt.) | Deductions (Area in Sq.mt.) | | | Proposed FAR Area (Sq.mt.) | Total FAR Area | Tnmt (No.) | |
|------------------|---------------------------------|-----------------------------|------|--------------|----------------------------------|-------------------|------------|----|
| | | StairCase | Lift | Lift Machine | Parking | Resi. | (Sq.mt.) | |
| Terrace Floor | 17.30 | 14.82 | 0.00 | 2.48 | 0.00 | 0.00 | 0.00 | 00 |
| Second Floor | 79.40 | 0.00 | 1.80 | 0.00 | 0.00 | 77.60 | 77.60 | 00 |
| First Floor | 79.40 | 0.00 | 1.80 | 0.00 | 0.00 | 77.60 | 77.60 | 01 |
| Ground Floor | 79.40 | 0.00 | 1.80 | 0.00 | 36.04 | 33.88 | 41.56 | 01 |
| Total: | 255.50 | 14.82 | 5.40 | 2.48 | 36.04 | 189.08 | 196.76 | 02 |

Deductions (Area in Sq.mt.)

5.40

Lift | Lift Machine | Parking

2.48

FAR Area

(Sq.mt.)

Resi.

189.08

189.08

196.76

196.76

36.04

2.48 36.04

Tnmt (No.)

SCHEDULE OF JOINERY:

A (RESIDENTIAL)

A (RESIDENTIAL)

A (RESIDENTIAL)

| | BLOCK NAME | NAME | LENGTH | HEIGHT | NOS | | |
|----------------------|-----------------|------|--------|--------|-----|--|--|
| | A (RESIDENTIAL) | D1 | 0.76 | 2.10 | 05 | | |
| | A (RESIDENTIAL) | D | 0.90 | 2.10 | 07 | | |
| | A (RESIDENTIAL) | ED | 1.05 | 2.10 | 02 | | |
| SCHEDULE OF JOINERY: | | | | | | | |
| | BLOCK NAME | NAME | LENGTH | HEIGHT | NOS | | |

1.50

1.80

1.20

Approval Condition:

This Plan Sanction is issued subject to the following conditions:

1. Sanction is accorded for the Residential Building at 225/16, 2ND BLOCK, THYAGARAJ NAGAR , BANGALORE., Bangalore. a).Consist of 1Ground + 2 only.

2. Sanction is accorded for Residential use only. The use of the building shall not be deviated to any

3.36.04 area reserved for car parking shall not be converted for any other purpose. 4.Development charges towards increasing the capacity of water supply, sanitary and power main has to be paid to BWSSB and BESCOM if any.

5. Necessary ducts for running telephone cables, cubicles at ground level for postal services & space for dumping garbage within the premises shall be provided. 6. The applicant shall INSURE all workmen involved in the construction work against any accident

/ untoward incidents arising during the time of construction. 7. The applicant shall not stock any building materials / debris on footpath or on roads or on drains.

The debris shall be removed and transported to near by dumping yard. 8. The applicant shall maintain during construction such barricading as considered necessary to prevent dust, debris & other materials endangering the safety of people / structures etc. in

9. The applicant shall plant at least two trees in the premises.

10.Permission shall be obtained from forest department for cutting trees before the commencement

11.License and approved plans shall be posted in a conspicuous place of the licensed premises. The building license and the copies of sanctioned plans with specifications shall be mounted on a frame and displayed and they shall be made available during inspections. 12.If any owner / builder contravenes the provisions of Building Bye-laws and rules in force, the Architect / Engineer / Supervisor will be informed by the Authority in the first instance, warned in the second instance and cancel the registration if the same is repeated for the third time. 13.Technical personnel, applicant or owner as the case may be shall strictly adhere to the duties and responsibilities specified in Schedule - IV (Bye-law No. 3.6) under sub section IV-8 (e) to (k). 14. The building shall be constructed under the supervision of a registered structural engineer. 15.On completion of foundation or footings before erection of walls on the foundation and in the case of columnar structure before erecting the columns "COMMENCEMENT CERTIFICATE" shall be obtained. 16.Drinking water supplied by BWSSB should not be used for the construction activity of the building. 17. The applicant shall ensure that the Rain Water Harvesting Structures are provided & maintained in good repair for storage of water for non potable purposes or recharge of ground water at all times having a minimum total capacity mentioned in the Bye-law 32(a). 18. If any owner / builder contravenes the provisions of Building Bye-laws and rules in force, the

authority will inform the same to the concerned registered Architect / Engineers / Supervisor in the first instance, warn in the second instance and cancel the registration of the professional if the same is repeated for the third time.

19. The Builder / Contractor / Professional responsible for supervision of work shall not shall not materially and structurally deviate the construction from the sanctioned plan, without previous approval of the authority. They shall explain to the owner s about the risk involved in contravention of the provisions of the Act, Rules, Bye-laws, Zoning Regulations, Standing Orders and Policy Orders of

20.In case of any false information, misrepresentation of facts, or pending court cases, the plan sanction is deemed cancelled.

Special Condition as per Labour Department of Government of Karnataka vide ADDENDUM (HosadaagiHoodike) Letter No. LD/95/LET/2013, dated: 01-04-2013 :

1.Registration of

Applicant / Builder / Owner / Contractor and the construction workers working in the construction site with the "Karnataka Building and Other Construction workers Welfare Board"should be strictly adhered to

2. The Applicant / Builder / Owner / Contractor should submit the Registration of establishment and list of construction workers engaged at the time of issue of Commencement Certificate. A copy of the and ensure the registration of establishment and workers working at construction site or work place. 3. The Applicant / Builder / Owner / Contractor shall also inform the changes if any of the list of workers engaged by him.

4.At any point of time No Applicant / Builder / Owner / Contractor shall engage a construction worker in his site or work place who is not registered with the "Karnataka Building and Other Construction workers Welfare Board".

1.Accommodation shall be provided for setting up of schools for imparting education to the children o f construction workers in the labour camps / construction sites.

2.List of children of workers shall be furnished by the builder / contractor to the Labour Department 3. Employment of child labour in the construction activities strictly prohibited.

4. Obtaining NOC from the Labour Department before commencing the construction work is a must. 5.BBMP will not be responsible for any dispute that may arise in respect of property in question. 6.In case if the documents submitted in respect of property in question is found to be false or fabricated, the plan sanctioned stands cancelled automatically and legal action will be initiated.

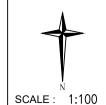
7. THE OWNER / BUILDER SHOULD ENSURE THE REQUIRED SAFETY MEASURES WHILE EXCAVATION FOR BASEMENT/FOUNDATION AND CONSTRUCTING THE BASEMENT/ FOUNDATION/STILT AND UPPER FLOORS WITH REGARD TO THE STABILITY OF THE STRUCTURE, SAFETY OF THE NEIGHBOURS AND CONSTRUCTION LABOURERS. OWNER/BUILDER WILL BE HELD RESPONSIBLE FOR ANY LAPSES IN THIS REGARD.

The plans are approved in accordance with the acceptance for approval by the Assistant Director of town planning (SOUTH) on date:08/07/2019 vide lp number: BBMP/Ad.Com./SUT/0142/19-20 to terms and conditions laid down along with this building plan approval.

Validity of this approval is two years from the date of issue.

ASSISTANT DIRECTOR OF TOWN PLANNING (SOUTH

BHRUHAT BENGALURU MAHANAGARA PALIKE



| AREA STATEMENT (BBMP) | VERSION NO.: 1.0.9 | • |
|-------------------------------------------|-------------------------------------------------------|-----------------------|
| ANEA STATEMENT (BBINIF) | VERSION DATE: 01/11/2018 | |
| PROJECT DETAIL: | | |
| Authority: BBMP | Plot Use: Residential | |
| Inward_No: BBMP/Ad.Com./SUT/0142/19-20 | Plot SubUse: Residential | |
| Application Type: Suvarna Parvangi | Land Use Zone: Residential (Main) | |
| Proposal Type: Building Permission | Plot/Sub Plot No.: 225/16 | |
| Nature of Sanction: New | PID No. (As per Khata Extract): 56-2-225 | |
| Location: Ring-II | Locality / Street of the property: 2ND BLO BANGALORE. | OCK, THYAGARAJ NAGAR, |
| Building Line Specified as per Z.R: NA | | |
| Zone: South | | |
| Ward: Ward-167 | | |
| Planning District: 211-Banashankari | | |
| AREA DETAILS: | | SQ.MT |
| AREA OF PLOT (Minimum) | (A) | 128.1 |
| NET AREA OF PLOT | (A-Deductions) | 128.1 |
| COVERAGE CHECK | • | • |
| Permissible Coverage area (75 | .00 %) | 96.1 |
| Proposed Coverage Area (61.9 | 79.4 | |
| Achieved Net coverage area (61.96 %) | | 79.4 |
| Balance coverage area left (13.03 %) | | 16.7 |
| FAR CHECK | | • |
| Permissible F.A.R. as per zonir | 224.2 | |
| Additional F.A.R within Ring I a | | 0.0 |
| Allowable TDR Area (60% of P | 0.0 | |
| Allowable max. F.A.R Plot with | 0.0 | |
| Total Perm. FAR area (1.75) | 224.2 | |
| Residential FAR (96.10%) | 189.0 | |
| Proposed FAR Area | 196.7 | |
| Achieved Net FAR Area (1.54) | | 196.7 |
| Balance FAR Area (0.21) | 27.4 | |
| BUILT UP AREA CHECK | | • |
| Proposed BuiltUp Area | | 255.5 |
| Achieved BuiltUp Area | | 255.5 |

Approval Date: 07/08/2019 3:03:04 PM

EXISTING (To be demolished)

COLOR INDEX PLOT BOUNDARY ABUTTING ROAD PROPOSED WORK (COVERAGE AREA) EXISTING (To be retained)


OWNER / GPA HOLDER'S SIGNATURE OWNER'S ADDRESS WITH ID NUMBER & CONTACT NUMBER

RAMESH KUMAR.R NO.213, 3RD CROSS, NEAR POST OFFICE, THYAGARAJNAGAR, BANGALORE.



ARCHITECT/ENGINEER/SUPERVISOR 'S SIGNATURE

Shobha. N no.06, Geleyara Balaga 1st Stage, Mahaslakshmipuram./nno.06, Geleyara Balaga 1st Stage, Mahaslakshmipuram. BCC/BL-3.2.3/E-2520/2003-04-Cancelled



PROJECT TITLE:

PLAN SHOWING THE PROPOSED RESIDENTIAL BUILDING ON PROPERTY NO. 225/16, 2ND BLOCK, THYAGARAJ NAGAR, BANGALORE.WARD NO: 167. PID NO:56-2-225/16.

RAMESH **DRAWING TITLE:**

SHEET NO: